1					
2					
3					
4					
5					
6	IN THE SUPERIOR COURT	Γ OF THE STATE OF ARIZONA			
7	IN AND FOR THE C	COUNTY OF MARICOPA			
8					
9	IN RE THE GENERAL ADJUDICATION OF ALL RIGHTS	W-1, W-2, W-3, W-4 (Consolidated)			
10	TO USE WATER IN THE GILA RIVER SYSTEM AND SOURCE				
11	KIVER STSTENT AND SOURCE	Contested Case No. W1-11-1505			
12					
13		ORDER INITIATING CONTESTED CASE AND SETTING INITIAL			
14		CONFERENCE			
15 16	CONTESTED CASE NAME: In re Guy I	F and Sara B McAfferty			
17	HSR INVOLVED: San Pedro Hydrograp				
18		of Maricopa County Superior Court is directed			
19		eset for <b>Tuesday, October 8, 2024, at 9:30 am.</b>			
20	NUMBER OF PAGES: 14				
21	General Explanation				
22	This order opens a case to determi	ne rights to use water on land that the Cochise			
23	County Assessor has identified as owned by the individuals or entities listed on				
24	Attachment A to this order. The first step in this case is an initial conference with the				
25	Court, scheduled for Tuesday, October	• 8, 2024, at 9:30 am., to determine if each			
26	landowner is interested in pursuing water	rights claims. Each current landowner MUST			
27	attend the scheduled initial conference if	they plan to pursue water rights claims. Failure			
28					

to appear at the initial conference could result in the dismissal of the case and the loss of
 potential surface water rights.

In this case, Guy F. McCafferty ("Claimant") filed Statement of Claimant ("SOC")
39-3810 to assert claims to use water on land that appears to comprise the Cochise County
tax parcels listed on Attachment A to this order.

During the initial conference, each current landowner must state whether he or she
intends to pursue water rights claims.

Additional background information on the process for determining water rights in Arizona can be found on Attachment B.

# <sup>10</sup> Details of the Case

8

9

11

SOC # 39-3810 contains the following claim(s):

12	Use	Quantity	Source
13	Irrigation	20 acre-feet annually	Groundwater
14	Stockwater	5 acre-feet annually	Groundwater

The Arizona Department of Water Resources ("ADWR") investigated the claims
made by the Claimant and prepared Watershed File Report ("WFR") # 112-14-DDB-004,
published in the Final 1991 San Pedro Watershed Hydrographic Survey Report ("HSR").
The WFR recorded that water was being used for the following purposes:

19	Use	Quantity	Source
20	Irrigation	Not reported	Groundwater

A copy of the WFR is attached as Attachment C. A map, prepared by ADWR,
showing the area investigated is attached as Attachment D.

After ADWR issued the WFR, objections were filed to the findings made in the WFR by the Gila River Indian Community, the San Carlos Apache Tribe, the Tonto Apache Tribe, the Yavapai-Apache Nation, Magma Copper, ASARCO, Salt River Project, and the United States of America. The objections are summarized in the table below:

1						
2	Objector	Summary of Objection(s)				
3 4	Gila River Indian Community, San Carlos Apache Tribe, Tonto Apache Tribe, and Yavapai-Apache Nation	Water-use rate, well registration filing missing from WFR.				
5 6	Magma Copper (now BHP) and ASARCO	Groundwater is not subject to the adjudication.				
7	Salt River Project	WFR does not quantify irrigation use and does not include diversion rate.				
8 9	United States of America	<ul> <li>Basis of right missing from WFR.</li> <li>The WFR shows a use discontinued for ≥ 5 years.</li> </ul>				
10 11		<ul> <li>The well listed by the WFR is inactive.</li> </ul>				
12	The purpose of this case is to consider the claims in SOC 39-3810 and to resolve					
13 14	the objections to WFR No. 112-14-DDB-004.					
15	Claimant and Landowners					
16	WFR 112-14-DDB-004 lists Guy F.	and Sara B. McAfferty as the owners of the				
17	property investigated in 1990. According t	to maps obtained from the Cochise County				
18	Assessor's ("Assessor") website, the land i	nvestigated appears to comprise the parcels				
19	listed on Attachment B to this order.					
20	A copy of the map showing the rel	levant tax parcels and current ownership is				
21	attached as Attachment A. The public record	ds of ADWR do not contain any assignments				
22	of the SOC listed in the WFR. Landowners	appear to have filed one or more SOCs since				
23	the issuance of the HSR. The additional SO	C(s) are described in the table below:				
		~				

24	SOC	Date	Claimant	Summary
25	39-14998	12/05/2001	Steve Ellis	2 acre-feet annually claimed for domestic use and related irrigation
26 27	39-15531	01/05/2005	Nelson M. and Doris K. Weaver	0.34 acre-feet annually for domestic use

In order to obtain a decreed water right, each property owner must present to the
 Court an SOC claiming a water right and evidence of that right. This evidence may
 include the relevant WFRs. Further, property owners must ensure that all water right
 claims are paired with the appropriate basis of right, e.g. a statement of claim, decree,
 stockpond registration, or water rights certificate.

If either the property owner proves to the Court the existence of a water right on
their property or enters into a valid settlement approved by the Court, the court will
recognize an enforceable water right in a "Final Decree." Ariz. Rev. Stat. § 45-257(B).

This is an order from the Court, and all parties must comply with the following
instructions. The failure to obey this, or any, court order may result in the dismissal of
this case and the loss of potential surface water rights. If you have questions regarding
this Order or any of the attachments, please contact the General Stream Adjudication,
Office of the Special Water Master, at (602) 372-4115. Please note that staff can only
answer administrative questions and cannot provide legal advice.

## **IT IS ORDERED:**

**1. Case Initiation.** This order initiates contested case W1-11-1505, *In re Guy F. and Sara B. McAfferty*. This case will resolve claims to use appropriable water asserted in Statement(s) of Claimant 39-3810 and objections that were filed to Watershed File Report No. 112-14-DDB-004.

2. Initial Conference. An initial conference shall be held on Tuesday, October
8, 2024, at 9:30 am. to determine whether each current landowner intends to pursue claims for water rights. The conference will be held using the Court Connect program. Instructions for Court Connect are attached as Attachment E. If you receive this Order by email, click on the red box "Join Court Connect Hearing" on the attached instructions to make an appearance. If you do not receive this Order by email, log into the Court Connect program on the internet by typing

<u>https://tinyurl.com/specialwatermaster</u>. If you do not have access to the internet, you may attend telephonically using the telephone number and access code included in the instructions for Court Connect.

**3. Parties.** The litigants in this contested case are the claimant(s), the current landowner(s), and all parties who filed objections to the Watershed File Report. The objector(s) in this case are the Gila River Indian Community, San Carlos Apache Tribe, Tonto Apache Tribe, Yavapai-Apache Nation, Magma Copper (now BHP), ASARCO, Salt River Project, and the United States of America.

 4. Objections. Copies of objections filed to this case can be found under the respective case names and numbers on the following website: http://www.superiorcourt.maricopa.gov/SuperiorCourt/GeneralStreamAdjudicati on/whatsNew.asp.

## 5. Court-Approved Mailing List.

1

2

3

4

5

6

7

8

9

10

11

12

13

14

15

16

17

18

19

20

28

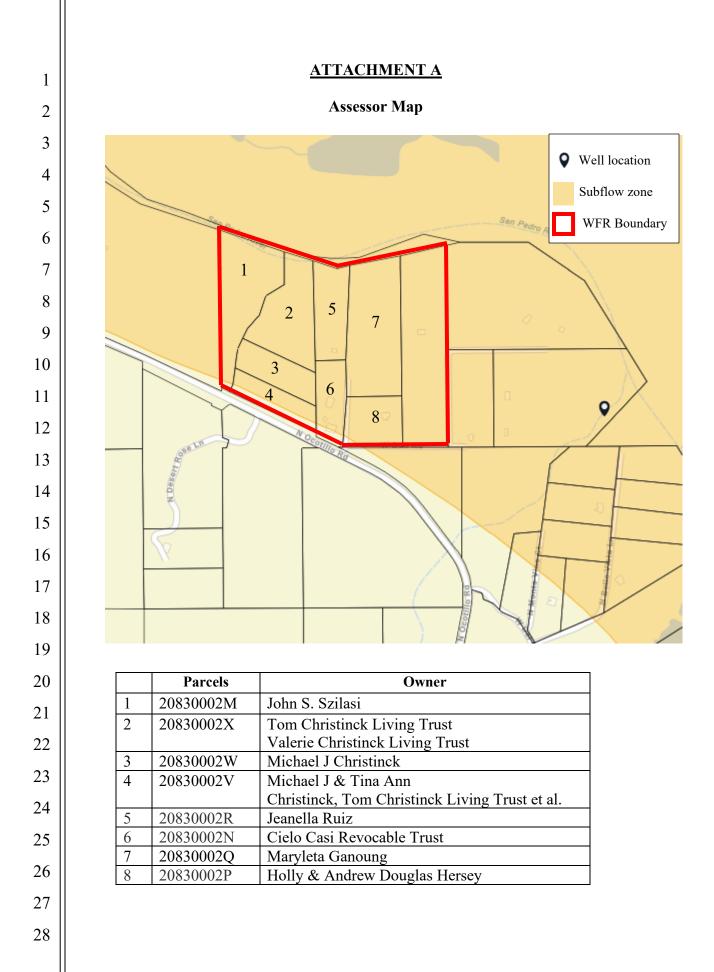
A. The initial Court-approved mailing list for this case shall include all persons listed on Attachment F to this order. The list may be modified only by filing a motion with the Special Master to amend the Court-approved mailing list. Litigants are responsible for using the current Court-approved mailing list.

B. A copy of any pleading filed with the Clerk of the Maricopa
County Superior Court in this case shall be served upon each person
listed on the Court-approved mailing list.

C. Claimants wishing to be added or removed from the mailing list
shall file a motion with the Special Master. Parties allowed to
intervene will be automatically added to the Court-approved mailing
list.

D. The Clerk of the Court will send copies of all minute entries and

orders issued in this case to the parties listed on the Court-approved mailing list. E. Claimants who would like to receive courtesy copies of minute entries and orders may request inclusion on an email list by sending a request to emily.natale@jbazmc.maricopa.gov. Signed this 11th day of September, 2024. Sherri L. Zendri Special Master On September 11, 2024, the original of the foregoing was delivered to the Clerk of the Maricopa County Superior Court for filing and distributing a copy to all persons listed on the Court-approved mailing list for this contested case, a copy of which is attached, and to all persons listed on the Court-approved mailing list for W1, W2, W3, and W4. Emily **Emily Natale** 



### ATTACHMENT B

2 3

4

5

6

7

8

9

1

## General Background on the Water Rights Determination Process in Arizona

A general stream adjudication is a judicial proceeding to determine the quantity and priority of all water rights in a river system. Arizona is undertaking general stream adjudications of both the Gila River and the Little Colorado River systems. A river system includes surface water flowing "in streams or other natural channels," groundwater sufficiently connected to that surface water, and water subject to claims by the federal government. Ariz. Rev. Stat. § 45-251(7). Recognizing and respecting water rights and the priority of such rights is important in Arizona where times of drought or water scarcity can occur.

All cases begin with the filing of a "Statement of Claimant," ("SOC") in which a property
owner makes a claim for a right to use surface water on their property. Ariz. Rev. Stat. § 45254(A). This person is the "claimant." The SOCs contain, among other characteristics, a
description of the source and quantity of the water used, the location of use, the location from
which the water was diverted, and the date when the water was first put to use. *Id.* § 45-254(C).

After the property owner files the SOCs, the Arizona Department of Water Resources ("ADWR") prepares a "Watershed File Report," ("WFR") in which ADWR investigates the claims in the SOCs and recommends water rights associated with the property. *Id.* § 45-256(B). ADWR compiles all WFRs for a watershed into a comprehensive Hydrographic Survey Report ("HSR") and publishes the report for public review and comment. In response, other claimants in the Adjudication may file "objections" disputing the information or recommendations in the WFR. The individuals who file objections are called "objectors."

This "contested case", one of thousands in the Gila River System, will evaluate claims asserted in specific Statements of Claimant while considering objections to the WFR that reported ADWR's initial inspection of those claims.

25 26

22

23

- 27
- 28

1	
2	
3	
4	
5	
6	
7	
8	
9	
10	<u>ATTACHMENT C</u>
11	Watershed File Report
12	
13	
14	
15	
16	
17	
18	
19	
20	
21	
22	
23	
24	
25	
26	
27	
28	
	9

LAND OWNER	WATERSHED FILE REPORT NUMBER
MCCAFFERTY, GUY F. & SARA B.	112-14-DDB-004

APPLICABLE FILINGS AND DECREES

CLEARLY STATED INFORMATION FROM FILINGS AND DECREES

	FILING		QUANTITY	USE L	OCATION	CLAIM	DIVERSION LOCATION
FILING NUMBER	STATUS	USES	IN AFA	SECTION	TWNP RNGE	DATE	SECTION TWNP RNGE
39-0003810		IRRIGATION	20.00	SEO7	1605 200E	1888	SESE07 160S 200E
		STOCK	5.00	SW08	1605 200E		NESE07 160S 200E
							NWSW08 1605 200E

DWR ANALYSIS OF FILINGS AND DECREES

FILING NUMBER	USES CLAIMED OR REFERENCED	USES FOUND BY DWR	APPLIES TO DIVERSIONS	APPLIES TO PWR NUMBERS
39-0003810	IRRIGATION STOCK	DISCONTINUED		IR090

DIVERSIONS

	LOCATION		
DIV #	SECTION TWNP	RNGE DIVERSION NAME	WATER SOURCE AND CLASSIFICATION
WO1	SESWSEO8 160S	200E UNNAMED	GROUNDWATER : ZONE 1 OF THE SAN PEDRO RIVER SHARED

### USES

LOCATION SUPPLIED BY PHOTO SOURCE PWR # SECTION TWNP RNGE DIVERSIONS WATER SOURCES DATE CHANGE FACILITY NAME IRO90 SESWOB 160S 200E W01 GROUNDWATER : ZONE 1 1955 NO SWSWOB 160S 200E

SHARED USES AND DIVERSIONS

\*\* WATER FROM WO1 FOUND IN FILE (112-14-DDB-5) IS USED IN THIS FILE

PWR SUMMARY

APPLICABLE APPLICABLE \*APPARENT FIRST USE DATE\* PWR # ADJ FILINGS PRE FILINGS DATE BASIS FOR DATE WATER SOURCES AND CLASSIFICATIONS IRO90 39-0003810 NONE 1955 1955 AERIAL PHOTO GROUNDWATER : ZONE 1 OF THE SAN PEDRO RIVER

QUANTITIES OF USE

PWR #	QUANTIFICATION TYPE	ACRES	CROP TYPE	EFF	WATER DUTY	ESTIMATED VOLUME	REMARKS
I R090	REGIONAL	18.5	NO CROP				DISCONTINUED IRRG.

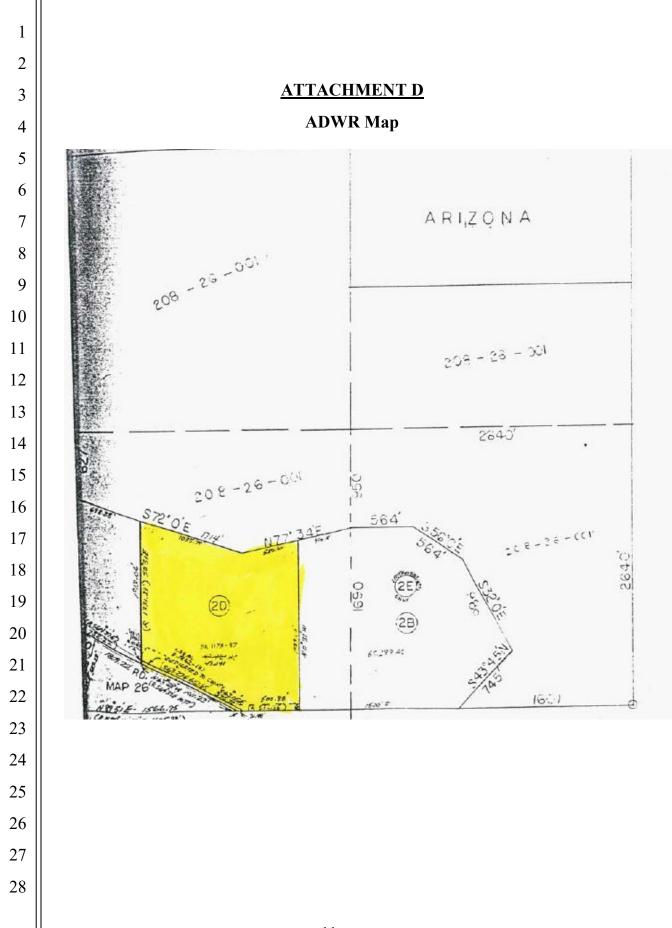
EXPLANATION

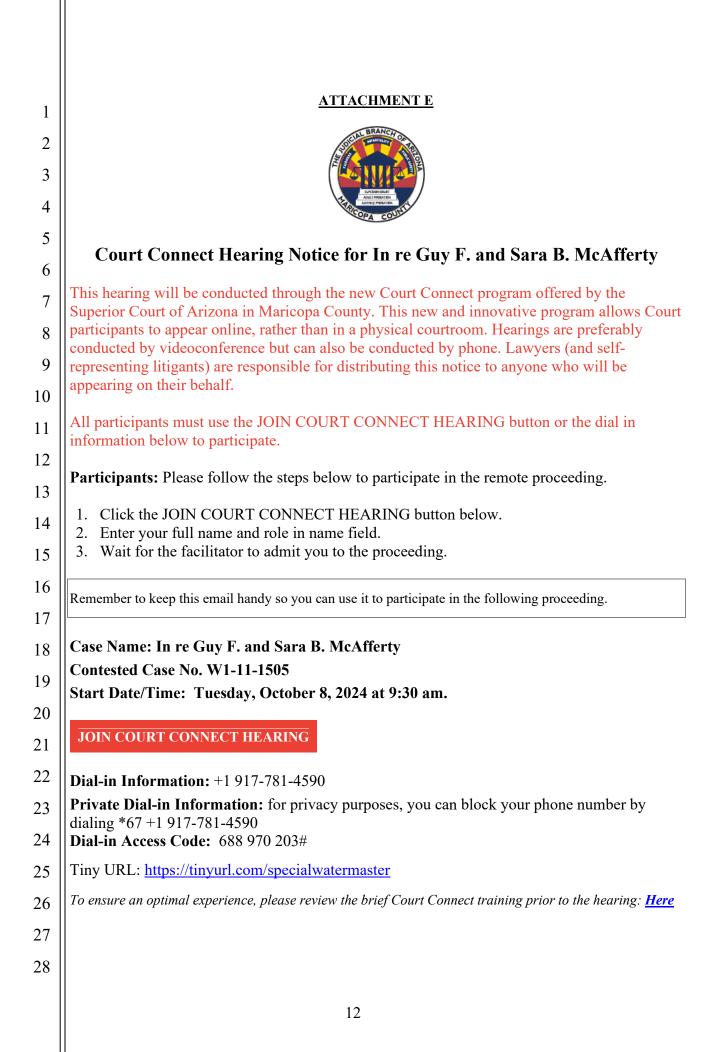
#### DIVERSIONS

W1 - WELL PROVIDES WATER FOR IRRIGATION AND STOCKWATERING USES.

USES AND RESERVOIRS

IR90 - DISCONTINUED IRRIGATION: D.W.R. HAS DETERMINED THAT NO IRRIGATION HAS OCCURRED ON THIS PROPERTY IN THE LAST FIVE YEARS, BUT THERE HAS BEEN IRRIGATION WITHIN THE PAST TEN YEARS BASED UPON A REVIEW OF HISTORICAL AERIAL PHOTOGRAPHY() AND FIELD INVESTIGATIONS.





1	ATTACHMENT F						
2	Initial Court-Ap	proved Mailing List					
3	Arizona Department of Water Resources	Guy F. McCafferty					
4	Kimberly R. Parks and Karen J. Nielsen 1110 West Washington, Suite 310	P.O. Box 757 Benson, AZ 85602					
5	Phoenix, AZ 85007	Nelson M. and Doris K. Weaver					
6	Clerk of the Superior Court	1210 W. Bell Rd.					
7	Maricopa County Attn: Water Case	Benson, AZ 85602					
8	601 West Jackson St.	Steve Ellis 2195 N. Ocotillo Rd.					
9	Phoenix, AZ 85003	Benson, AZ 85602					
10	Special Master Sherri Zendri Superior Court of Arizona	Holly & Andrew Douglas Hersey					
11	201 W. Jefferson Street	2191 N PK Ranch Rd					
12	Courtroom 301 Phoenix, AZ 85003	Benson, Az 85602-8217					
13	Laura Boyer & Maggie Woodward	Susan B. Montgomery, Robyn Interpreter Montgomery & Interpreter PLC					
14	U. S. Department of Justice – ENRD	3301 E Thunderbird Road					
14	P.O. Box 7611, Ben Franklin Station Washington, DC 20044	Phoenix, AZ 85032					
		Gila River Indian Community					
16	Alexander B. Ritchie San Carlos Apache Tribe	Javier Ramos and Sunshine Manuel Office of the General Counsel					
17	Office of the Attorney General	P.O. Box 97					
18	PO Box 40 San Carlos, AZ 85550	Sacaton, AZ 85147					
19	Joe P. Sparks and Laurel A. Hermann	Merrill C. Godfrey and Brette A. Pena Akin Gump Straus Hauer & Feld LLP					
20	The Sparks Law Firm, P.C.	2001 K Street, N.W.					
21	7503 First Street Scottsdale, AZ 85251-4573	Washinton, DC 20006					
22		BHP Copper					
23	Jeremiah Weiner, Brett Stavin, and Jay Lee Rosette, LLP.	c/o John D. Burnside Snell and Wilmer, L.L.P.					
24	120 S. Ash Avenue, Suite 201 Tempe, AZ 85281	One E. Washington Street Suite 2700					
25		Phoenix, AZ 85004-2556					
26	Maryleta Ganoung PO Box 101						
27	Elfrida, Az 85610-0101						
28							
20							

1 2 3 4 5 6 7 8 9	Salt River Project J. B. Weldon, M. A. McGinnis, M. K. Foy Salmon, Lewis & Weldon 2850 E. Camelback Rd. Suite 200 Phoenix, AZ 85016 Lauren Caster Fennemore Craig, P.C. 2394 East Camelback Road Ste 600 Phoenix, AZ 85016 John S. Szilasi 2223 N Ocotillo Rd. Benson, AZ 85602-8231	Tom, Michael J., Tina Ann, and Valerie Christinck Living Trust 2647 State Highway 34 Wheatland, WY 82201-8205 Jeanella Ruiz PO Box 1635 Benson, Az 85602-1635 Cielo Casi Revocable Trust 2198 N PK Ranch Rd Benson, Az 85602-8217
10		
11		
12		
13		
14		
15		
16		
17		
18		
19		
20		
21		
22		
23		
24		
25		
26		
27		
28		